

# **ASX Announcement**

ASX: DYL

30 August 2012

# EXCEPTIONAL EXPLORATION RESULTS FROM THE OMAHOLA PROJECT

### **KEY POINTS**

- Exceptional results from the Ongolo and MS7 Alaskites exploration programme have been confirmed by XRF Fusion chemical assay.
- The relatively shallow intersections of reasonable widths and grades, mostly well in excess of 400 ppm U<sub>3</sub>O<sub>8</sub>, continue to reinforce the prospect of open pit mining with cost effective low stripping ratios.
- Additional encouraging results have also been confirmed from reconnaissance drilling in the Ongolo South area.
- At Ongolo, selected results include:

0	ALAR1329	5 metres at 603 ppm U <sub>3</sub> O <sub>8</sub> from 52 metres
	and	6 metres at 1,012 ppm U <sub>3</sub> O <sub>8</sub> from 62 metres
0	ALAR1272	3 metres at 1,438 ppm U <sub>3</sub> O <sub>8</sub> from 159 metres
	and	4 metres at 2,316 ppm U <sub>3</sub> O <sub>8</sub> from 167 metres
0	ALAR1276	12 metres at 565 ppm U <sub>3</sub> O <sub>8</sub> from 188 metres
	and	10 metres at 622 ppm U <sub>3</sub> O <sub>8</sub> from 206 metres

Selected results from MS7 included:

0	ALAR1359	14 metres at 582 ppm U <sub>3</sub> O <sub>8</sub> from 37 metres
0	ALAR1345	10 metres at 666 ppm U <sub>3</sub> O <sub>8</sub> from 41 metres
0	ALAR1323	15 metres at 409 ppm U <sub>3</sub> O <sub>8</sub> from 57 metres
0	ALAR1333	10 metres at 581 ppm U <sub>3</sub> O <sub>8</sub> from 57 metres
0	ALAR1341	18 metres at 433 ppm U <sub>3</sub> O <sub>8</sub> from 65 metres
	and	12 metres at 414 ppm U <sub>3</sub> O <sub>8</sub> from 108 metres
0	ALAR1352	5 metres at 1,568 ppm U <sub>3</sub> O <sub>8</sub> from 118 metres

• Mineralisation intersected between Reconnaissance Lines 9 and 13 indicate continuity of mineralisation along strike towards the Ongolo South Prospect:

0	ALAR1265	2 metres at 700 ppm U <sub>3</sub> O <sub>8</sub> from 21 metres
0	and	4 metres at 482 ppm U <sub>3</sub> O <sub>8</sub> from 55 metres
0	ALAR1268	5 metres at 417 ppm U <sub>3</sub> O <sub>8</sub> from 118 metres
0	ALAR1270	4 metres at 802 ppm U <sub>3</sub> O <sub>8</sub> from 168 metres

Advanced stage uranium explorer Deep Yellow Limited (ASX: DYL) is pleased to announce exploration results from a programme conducted by its wholly owned subsidiary Reptile Uranium Namibia (Pty) Ltd (RUN) from its Omahola Project (Figure 1). The programme (Figures 2 and 4) is primarily designed to increase the size and confidence of existing resources as well as test for lateral and depth extensions. Reconnaissance drilling has also been conducted, looking to find new satellite deposits for the Project.

Level 1, 329 Hay Street, Subiaco, WA 6008 / PO Box 1770, Subiaco, WA 6904 Tel : 61 8 9286 6999 / Fax : 61 8 9286 6969 / ABN 97 006 391 948 Email: info@deepyellow.com.au / Website: www.deepyellow.com.au

1D) "We are pleased with this latest batch of results which continue to demonstrate the potential of the Omahola Project" Managing Director Greg Cochran said. "In fact the success of the programme prompted us to extend drilling at MS7 for a further two weeks to ensure we maximise the data to be included in the planned October resource update. When the rigs move to Ongolo we will be focussing on priority areas that should add further tonnes and grade to our largest alaskite deposit, whilst the encouraging results from the reconnaissance drilling show the blue sky potential of the project and the region as a whole."

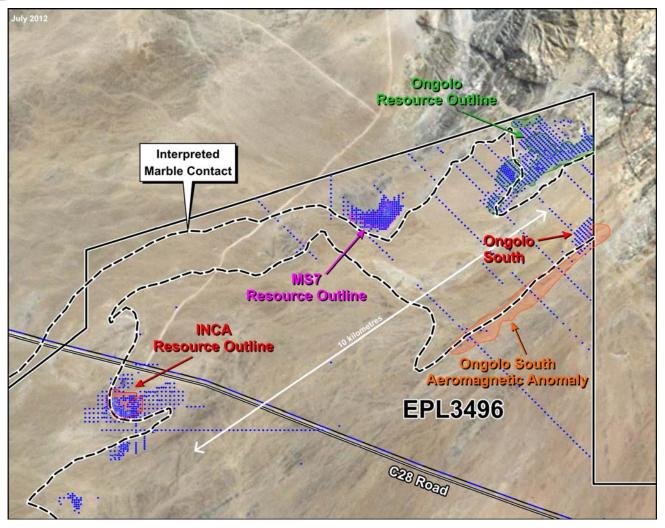


Figure 1: Resource Outlines and Drilling – Omahola Project Area

### **Ongolo Deposit**

There were some exceptional intersections from the central sector of the Ongolo deposit (Figure 2) which outlined a relatively shallow, wide high grade zone which is open to depth. This zone will be tested by further drilling in the coming months together with the southwest sector of the deposit ahead of a JORC Mineral Resource update later in the year.





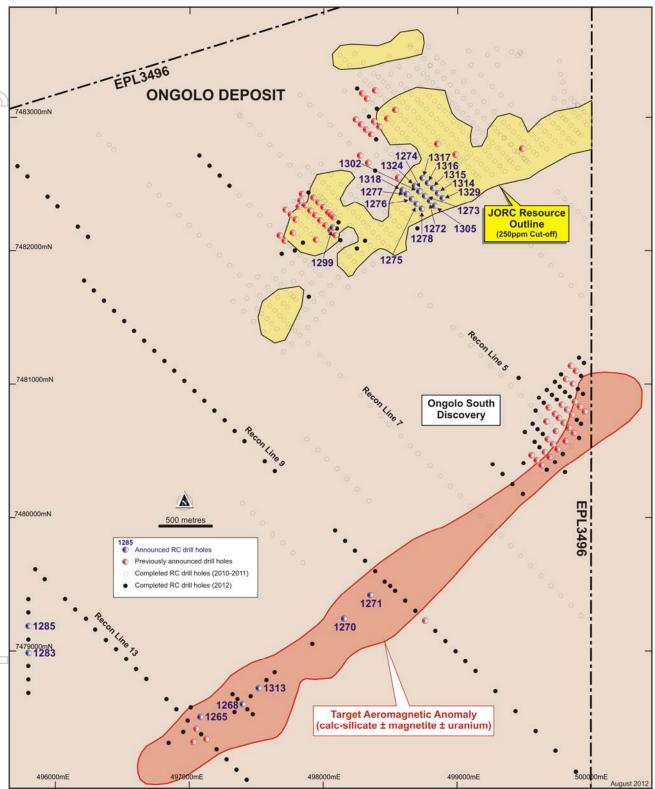


Figure 2: Ongolo Deposit and Ongolo South Prospect Drill Hole Location Plan – August 2012



The latest available chemical assay results are given in full in Appendix 1, whilst selected significant results include:

0	ALAR1305	3 metres at 1,311 ppm U <sub>3</sub> O <sub>8</sub> from 44 metres
0	ALAR1329	5 metres at 603 ppm U <sub>3</sub> O <sub>8</sub> from 52 metres
	and	6 metres at 1,012 ppm U <sub>3</sub> O <sub>8</sub> from 62 metres
0	ALAR1278	6 metres at 554 ppm U <sub>3</sub> O <sub>8</sub> from 61 metres
0	ALAR1277	8 metres at 434 ppm U <sub>3</sub> O <sub>8</sub> from 111 metres
	and	5 metres at 431 ppm U <sub>3</sub> O <sub>8</sub> from 172 metres
	and	5 metres at 536 ppm U <sub>3</sub> O <sub>8</sub> from 208 metres
	and	4 metres at 479 ppm U <sub>3</sub> O <sub>8</sub> from 249 metres
0	ALAR1272	3 metres at 1,438 ppm U <sub>3</sub> O <sub>8</sub> from 159 metres
	and	4 metres at 2,316 ppm U <sub>3</sub> O <sub>8</sub> from 167 metres
0	ALAR1276	12 metres at 565 ppm U <sub>3</sub> O <sub>8</sub> from 188 metres
	and	10 metres at 622 ppm U <sub>3</sub> O <sub>8</sub> from 206 metres
0	ALAR1324	6 metres at 793 ppm U <sub>3</sub> O <sub>8</sub> from 250 metres

Particularly encouraging is that the drilling is confirming contiguous zones of mineralised alaskite open to depth such as intersected in holes such as ALAR 1305, 1272, and 1324 (Figure 2 and Table 2) in the 'central' Ongolo Area.



Figure 3: RC Drilling at the Ongolo Deposit

## Ongolo South Reconnaissance Drilling Programme

Initial drilling results from drilling on Reconnaissance Line 13 and a deep intersection on Reconnaissance Line 9 highlighted the prospectivity of an aeromagnetic anomaly along strike (Figures 1 and 2) southwest from the Ongolo South Prospect. Results from reconnaissance drilling along the anomaly, whilst at an early stage are encouraging and will be followed-up in 2013. Selected results include:

0	ALAR1265	2 metres at 700 ppm U <sub>3</sub> O <sub>8</sub> from 21 metres
	and	4 metres at 482 ppm U <sub>3</sub> O <sub>8</sub> from 55 metres
0	ALAR1268	5 metres at 417 ppm U <sub>3</sub> O <sub>8</sub> from 118 metres
~	AL A D 1 2 7 0	A motroe at 802 nnm UsOs from 168 motroe

 $\circ$  ALAR1270 4 metres at 802 ppm U<sub>3</sub>O<sub>8</sub> from 168 metres



### **MS7** Deposit

Exploration results from a programme focussing in the eastern sector of the MS7 deposit returned several high grade relatively shallow intercepts that will require further infill drilling to close off mineralisation (Figure 4). RC drilling will continue at MS7 for a further two weeks before relocating to Ongolo. The latest available chemical assay results are given in Appendix 1, Table 2, whilst selected significant results include:

0	ALAR1323	7 metres at 466 ppm U₃O₅ from 7 metres
	and	6 metres at 450 ppm U <sub>3</sub> O <sub>8</sub> from 37 metres
	and	15 metres at 409 ppm U <sub>3</sub> O <sub>8</sub> from 57 metres
0	ALAR1220	11 metres at 400 ppm U <sub>3</sub> O <sub>8</sub> from 25 metres
	and	7 metres at 1,636 ppm U <sub>3</sub> O <sub>8</sub> from 143 metres
0	ALAR1359	14 metres at 582 ppm U <sub>3</sub> O <sub>8</sub> from 37 metres
0	ALAR1345	10 metres at 666 ppm U <sub>3</sub> O <sub>8</sub> from 41 metres
0	ALAR1333	10 metres at 581 ppm U <sub>3</sub> O <sub>8</sub> from 57 metres
0	ALAR1341	18 metres at 433 ppm U <sub>3</sub> O <sub>8</sub> from 65 metres
	and	12 metres at 414 ppm U <sub>3</sub> O <sub>8</sub> from 108 metres
0	ALAR1343	4 metres at 456 ppm U <sub>3</sub> O <sub>8</sub> from 86 metres
	and	5 metres at 1,160 ppm U <sub>3</sub> O <sub>8</sub> from 96 metres
0	ALAR1344	9 metres at 538 ppm U <sub>3</sub> O <sub>8</sub> from 107 metres
	and	7 metres at 634 ppm U <sub>3</sub> O <sub>8</sub> from 121 metres
0	ALAR1352	5 metres at 1,568 ppm U <sub>3</sub> O <sub>8</sub> from 118 metres
0	ALAR1350	38 metres at 417 ppm U <sub>3</sub> O <sub>8</sub> from 165 metres

During the current drilling operations downhole logging has returned additional wide high grade intercepts as equivalent uranium readings which will be confirmed, in line with DYL standard practice, by XRF chemical assay in the coming weeks.

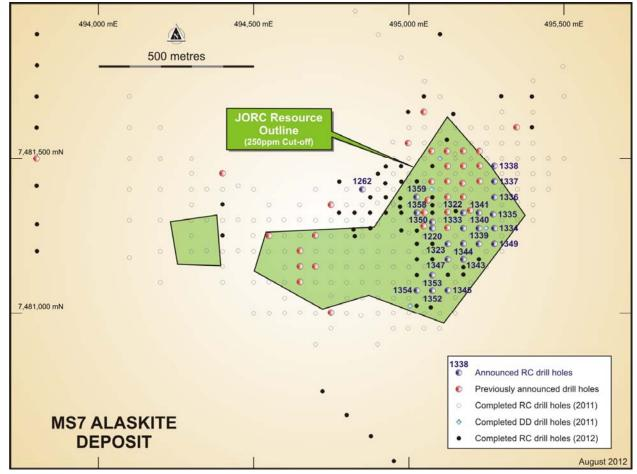


Figure 4: MS7 Alaskite Deposit Drill Hole Location Plan – August 2012

Ends



# 

### For further information regarding this announcement, contact:

Greg Cochran Managing Director Phone: +61 8 9286 6999 Email: info@deepyellow.com.au

For further information on the Company and its projects - visit the website at www.deepyellow.com.au

### **About Deep Yellow Limited**

Deep Yellow Limited is an ASX-listed, advanced stage uranium exploration company with projects in the southern African nation of Namibia. It also has a listing on the Namibian Stock Exchange.

Deep Yellow's focus is in Namibia where its operations are conducted by its 100% owned subsidiary Reptile Uranium Namibia (Pty) Ltd (RUN). Its flagship is the Omahola Project currently under Pre-Feasibility Study with concurrent resource drill-outs on the high grade Ongolo Alaskite – MS7 trend. It is also evaluating a stand-alone project for its Tubas- Sand uranium deposit utilising physical beneficiation techniques it successfully tested in 2011.

In Australia the Company owns the Napperby Uranium Project and numerous exploration tenements in the Northern Territory and in the Mount Isa District in Queensland.

### **Compliance Statement**

The information in this report that relates to Exploration Results and to Mineral Resources or Ore Reserves is based on information compiled by Dr Leon Pretorius a Fellow of The Australasian Institute of Mining and Metallurgy. Dr Pretorius has sufficient experience which is relevant to the style of mineralisation and type of deposit under consideration and to the activity which he is undertaking to qualify as a Competent Person as defined in the 2004 Edition of the 'Australasian Code for Reporting of Exploration Results, Mineral Resources and Ore Reserves'. Dr Pretorius consents to the inclusion in the report of the matters based on his information in the form and context in which it appears.



### APPENDIX 1: Omahola Project - XRF Fusion Chemical Assay Results - August 2012

### Table 1: Ongolo Area

Hole	mE	mN	Azi	TD	Dip	Dept	h (m)	Interval	SS Fusion	GTM
поне	1116	IIIN	AZI		ыр	From	То	(m)	cU₃Oଃ (ppm)	GIN
Ongolo										
ALAR1265	497085	7478515	135	215	-60	21	23	2	700	1,40
and						55	59	4	482	1,92
ALAR1268	497398	7478615	135	217	-60	111	112	1	632	632
and						118	123	5	417	2,08
ALAR1270	498155	7479255	135	220	-60	168	172	4	802	3,20
ALAR1271	498352	7479430	135	220	-60	131	132	1	568	568
ALAR1272	498796	7482384	135	185	-60	159	162	3	1,438	4,31
and						167	171	4	2,316	9,26
ALAR1273	498759	7482422	135	255	-60	70	71	1	482	482
and						73	75	2	436	872
and						80	81	1	551	551
and						119	120	1	489	489
and						123	125	2	423	846
and						207	208	1	505	505
ALAR1274	498722	7482459	135	325	-60	43	44	1	572	572
and						48	50	2	909	1,81
and						67	69	2	696	1,39
and						138	140	2	401	802
and						180	181	1	474	474
and						215	216	1	445	445
and						241	245	4	415	1,66
and						313	314	1	499	499
and						318	321	3	410	1,23
ALAR1275	498698	7482362	135	227	-60	81	83	2	497	994
ALAR1276	498662	7482399	135	265	-60	64	66	2	482	964
and						144	146	2	408	816
and						158	160	2	432	864
and						188	200	12	565	6,78
and						206	216	10	622	6,22
and						220	222	2	412	824
ALAR1277	498624	7482436	135	307	-60	54	55	1	468	468
and		1402400				56	57	1	425	42
and						111	119	8	434	3,47
and						169	170	1	497	497
and						172	177	5	431	2,15
and						208	213	5	536	2,68
and						249	253	4	479	1,91
and						278	280	2	491	982
and						299	300	1	605	605
ALAR1278	498736	7482324	135	161	-60	61	67	6	554	3,32
ALAR1299	498071	7482324	315	200	-60	145	151	6	557	3,32
ALAR1299	498717	7482455	0	321	-90	60	62	2	452	904
and		1-02-100	U	521	-30	65	68	3	432	1,32
and						116	117		445	44
and						196	197	1	445	44:
and						190	200	1	402	404
and						209	200		530	
anu						209	211	2 1	530	1,06 560
and										



	11-1-			A -:	TD	Dia	Dept	h (m)	Interval	SS Fusion	OTM
	Hole	mE	mN	Azi	TD	Dip	From	То	(m)	cU₃Oଃ (ppm)	GTM
	ALAR1313	497518	7478735	135	223	-60	99	101	2	468	936
	ALAR1314	498856	7482444	135	236	-60	115	117	2	420	840
	and						119	122	3	423	1,269
>>	and						182	186	4	450	1,800
	D and						188	192	4	540	2,160
	ALAR1315	498819	7482481	135	235	-60	170	172	2	479	958
	and						185	188	3	440	1,320
	and						195	198	3	462	1,386
$\square$	and						200	204	4	427	1,708
$\bigcirc$	and						207	209	2	440	880
	ALAR1318	498594	7482467	135	320	-60	60	61	1	431	431
	and						158	161	3	602	1,806
11	and						258	259	1	412	412
JU	and						291	294	3	431	1,293
10	and						309	310	1	492	492
J/J)	ALAR1316	498781	7482519	135	275	-60	167	175	8	517	4,136
	ALAR1317	498744	7482556	135	297	-60	174	179	5	409	2,045
	and						183	184	1	422	422
	and						213	215	2	426	852
	ALAR1324	498684	7482496	0	311	-90	246	248	2	954	1,908
	and						250	256	6	793	4,758
	and						259	261	2	414	828
	and						266	272	6	415	2,490
	ALAR1329	498894	7482407	135	181	-60	52	57	5	603	3,015
	and						62	68	6	1,012	6,072
	and						149	152	3	488	1,464
$\square$	Reconnaissa	1			1	1	1	F	[		
$\bigcirc$	ALAR1265	497085	7478515	135	215	-60	21	23	2	700	1,400
	and						55	59	4	482	1,928
( )	ALAR1268	497398	7478615	135	217	-60	111	112	1	632	632
90	and						118	123	5	417	2,085
	ALAR1270	498155	7479255	135	220	-60	168	172	4	802	3,208
20	ALAR1271	498352	7479430	135	220	-60	131	132	1	568	568
	ALAR1283	495800	7479000	180	211	-60	160	164	4	422	1,688
	ALAR1285	495800	7479200	180	200	-60	161	163	2	434	868
$\sim$	ALAR1313	497518	7478735	135	223	-60	99	101	2	468	936
	calo Val	culated by n ues of appr	nultiplying th	e interva )0 ppm L	ıl (m) x U J₃Oଃ are o	3O8 (ppm	1)		-	de thickness me environment and	
П											



### Table 2: MS7 Deposit

Hole	mE	mN	Azi	TD	Dip	Dept	h (m)	Interval	SS Fusion	GTM
TIOLE			<b>A</b> 21		Бір	From	То	(m)	cU₃Oଃ (ppm)	GIN
ALAR1220	495075	7481275	180	214	-60	25	36	11	400	4,40
and						143	150	7	1,636	11,45
and						160	161	1	1,538	1,53
ALAR1262	494850	7481400	180	341	-60	273	275	2	405	810
and						287	293	6	461	2,76
ALAR1322	495175	7481325	180	220	-60	70	73	3	404	1,21
and						112	113	1	406	406
and						121	122	1	555	555
and						140	144	4	409	1,63
and						164	168	4	472	1,88
ALAR1323	495125	7481225	180	151	-60	37	43	6	450	2,70
						57	72	15	409	6,13
						76	83	7	466	3,26
ALAR1333	495175	7481275	180	220	-60	57	67	10	581	5,81
and						70	74	4	792	3,16
and						120	123	3	436	1,30
ALAR1334	495275	7481275	180	109	-60	88	91	3	409	1,22
and	400210	1401210	100	100		96	97	1	751	75
and						83	86	3	837	2,51
ALAR1335	495271	7481320	180	139	-60	33	36	3	404	1,21
and	433271	7401320	100	133	-00	48	50	2	403	80
and						79	86	7	940	6,58
and						91	93	2	409	<u> </u>
and						96	100	4	607	2,42
ALAR1336	495275	7481375	180	223	-60	53	57	4	423	1,69
and	493273	1401313	100	223	-00	75	79	4	550	,
ALAR1337	495275	7481426	180	187	-60	60	61	4	448	<u>2,20</u> 448
and	493273	7401420	100	107	-00	64	65	1	448	440
ALAR1338	495275	7401476	180	199	-60	109	110	1	408	400
ALAR1330	495275	7481476 7481225	180	151	-60	25	26	1	429	42:
and	495225	7401223	100	151	-00	33			431	
and						33 139	38 140	5	-	<u>2,21</u> 40 <sup>,</sup>
	405005	7404075	400	400	<u> </u>			1	401	
ALAR1340	495225	7481275	180	163	-60	79	80	1	449	449
ALAR1341	495225	7481325	180	181	-60	65	83	18	433	7,79
and						89	91	2	515	1,03
	105175	7404475	100	400	60	108	120	12	414	4,96
ALAR1343	495175	7481175	180	133	-60	67 72	68 72	1	503	503
and						72	73	1	450	450
and						86	90	4	456	1,82
						92	94	2	412	824
	4054-5	7404000	400	400		96	101	5	1,160	5,80
ALAR1344	495175	7481226	180	139	-60	34	35	1	459	459
and						76	78	2	469	938
and						107	116	9	538	4,84
and						121	128	7	634	4,43
ALAR1347	495125	7481175	180	151	-60	68	71	3	448	1,34
ALAR1345	495125	7481075	180	121	-60	19	21	2	778	1,55
and						41	51	10	666	6,66
ALAR1349	495275	7481225	180	109	-60	60	61	1	400	400
ALAR1350	495075	7481295	0	325	-90	0	4	4	603	2,41
and						37	41	4	470	1,88



Hole	mE	mN	Azi	тр	Dip	Dept	h (m)	Interval	SS Fusion	GTM
поје	me	mn	AZI	TD	рір	From	То	(m)	cU₃Oଃ (ppm)	GTW
and						46	50	4	403	1,612
and						165	203	38	417	15,846
and						222	225	3	995	2,985
and						230	232	2	413	826
and						260	261	1	510	510
and						272	279	7	403	2,821
ALAR1352	495075	7481075	180	145	-60	28	31	3	627	1,881
and						40	44	4	497	1,988
and						49	50	1	446	446
and						53	54	1	493	493
and						118	123	5	1,568	7,840
ALAR1353	495075	7481125	180	181	-60	17	20	3	690	2,070
and						48	49	1	604	604
ALAR1354	495025	7481075	180	181	-60	74	79	5	487	2,435
ALAR1358	495025	7481325	180	247	-60	83	89	6	691	4,146
and						159	161	2	431	862
and						206	212	6	881	5,286
and						224	230	6	415	2,490
ALAR1359	495025	7481376	180	319	-60	21	24	3	904	2,712
and						37	51	14	582	8,148
and						59	67	8	424	3,392
and						83	86	3	412	1,236
and						149	157	8	411	3,288
and						214	216	2	407	814
and						267	268	1	411	411

TD is total depth of hole;  $U_3O_8$  is a chemical assay by Fusion XRF. GTM is grade thickness metre and is calculated by multiplying the interval (m) x  $U_3O_8$  (ppm)

Values of approximately 400 ppm U<sub>3</sub>O<sub>8</sub> are deemed to be significant by DYL in this environment and therefore lower average values are not reported.